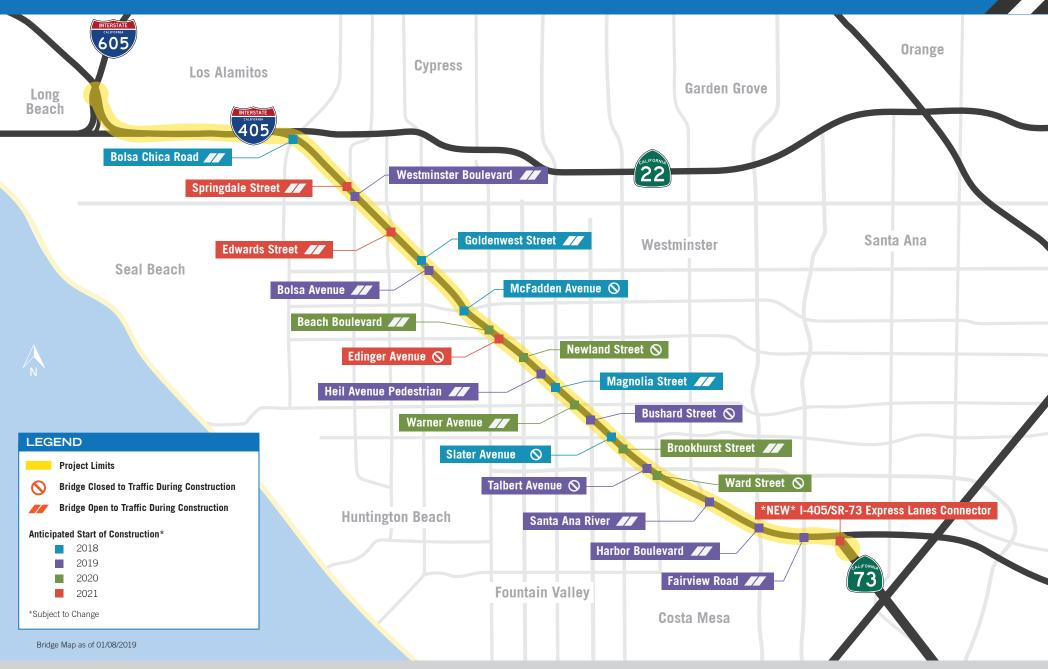
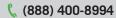
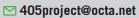


Bridge Construction Map



For more information, please contact the 405 Community Outreach Team:



















Bridge Replacement Fast Facts

BRIDGE REPLACEMENTS							
	ţ.			<u> </u>		₹	
	Construction	No. o	f Lanes	Sidewalks		Bike Lanes	
	Start Date*	Current	Future	Current	Future	Current	Future
Bolsa Avenue	2019	5	7	EB	EB/WB	None	EB/WB
Bolsa Chica Road	2018	4	8	NB	NB	None	NB/SB
Brookhurst Street	2020	8	8	NB/SB	NB/SB	None	NB/SB
Bushard Street	2019	4	4	NB/SB	NB/SB	NB/SB	NB/SB
Edinger Avenue	2021	4	4	EB	EB/WB	None	EB/WB
Edwards Street	2021	4	4	NB/SB	NB/SB	NB/SB	NB/SB
Fairview Road	2019	10	10	NB/SB	NB/SB	NB/SB	NB/SB
Goldenwest Street	2018	5	8	NB	NB/SB	None	NB/SB
Heil Avenue Pedestrian	2019						
Magnolia Street	2018	4	6	SB	NB/SB	None	NB/SB
McFadden Avenue	2018	2	4	WB	EB/WB	None	EB/WB
Newland Street	2020	2	4	SB	NB/SB	None	NB/SB
Slater Avenue	2018	4	4	NB/SB	NB/SB	NB/SB	NB/SB
Springdale Street	2021	4	4	NB	NB/SB	None	NB/SB
Talbert Avenue	2019	4	6	NB/SB	NB/SB	None	NB/SB
Ward Street	2020	2	4	SB	NB/SB	NB/SB	NB/SB
Warner Avenue	2020	8	8	EB	EB/WB	NB/SB	EB/WB
Westminster Boulevard	2019	6	6	EB	EB/WB	None	EB/WB

LEGEND: (NB) Northbound (SB) Southbound (EB) Eastbound (WB) Westbound (None) No Planned Improvements *Subject to Change













